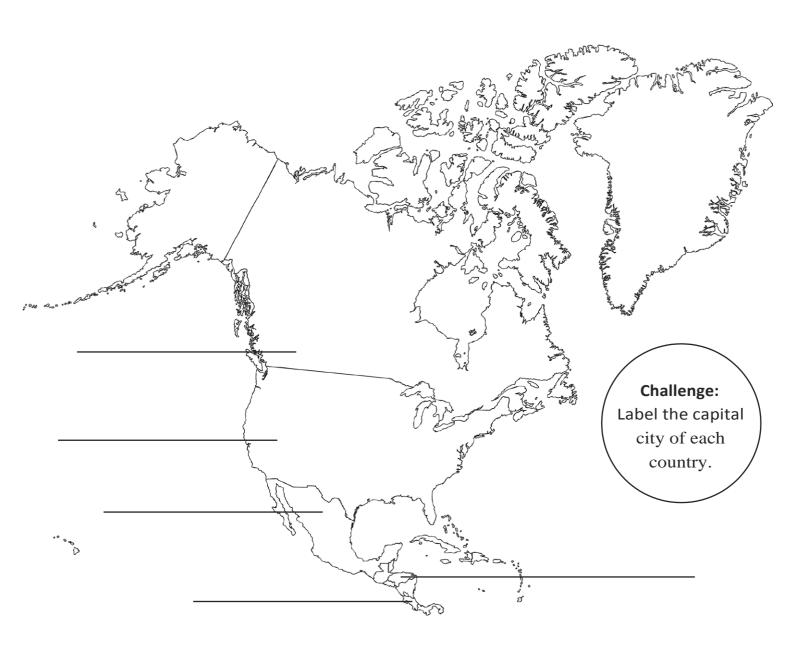


I can identify the countries of North and South America.

I can identify the capital city of a country.



1. Use an atlas to help you find and label these five countries of **North America** on your map. **Mexico, Costa Rica, USA, Canada, Honduras** 







I can identify the countries of North and South America.

I can identify the capital city of a country.



2. Use an atlas to help you find and label these five countries of **South America** on your map. **Uruguay, Colombia, Ecuador, Venezuela, Bolivia** 

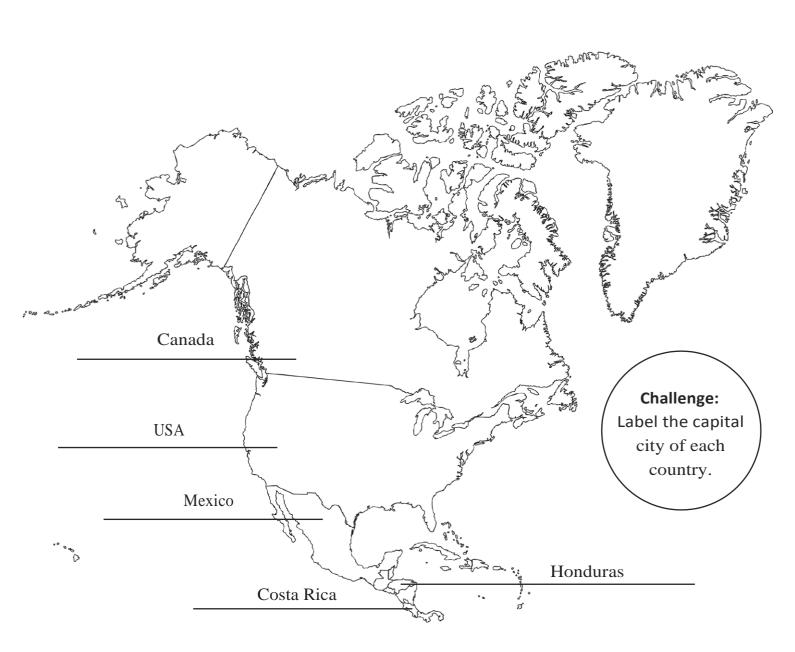






#### Map of the Americas Answers

1. Use an atlas to help you find and label these five countries of **North America** on your map. **Mexico, Costa Rica, USA, Canada, Honduras** 



#### **Challenge Answers**

Canada - Ottawa

USA – Washington DC

Mexico – *Mexico City* 

Costa Rica - San José

Honduras - **Tegucigalpa** 





#### Map of the Americas Answers

2. Use an atlas to help you find and label these five countries of **South America** on your map. **Uruguay, Colombia, Ecuador, Venezuela, Bolivia** 



Venezuela – **Caracas** 

Ecuador – **Quito** 

Bolivia - Sucre (Also accept La Paz (De Facto Capital))

Uruguay - Montevideo





I can identify the countries of North and South America.

I can identify the capital city of a country.

Label the following countries of the Americas:
 Uruguay, Canada, Mexico, Colombia, Ecuador,
 Costa Rica, Venezuela, Belize, Bolivia, USA.





Mexico City, Washington DC, Brasilia, Nassau, Bogata, Buenos Aires.

×





## Map of the Americas Answers

Label the following countries of the Americas:
 Uruguay, Canada, Mexico, Colombia, Ecuador,
 Costa Rica, Venezuela, Belize, Bolivia, USA.





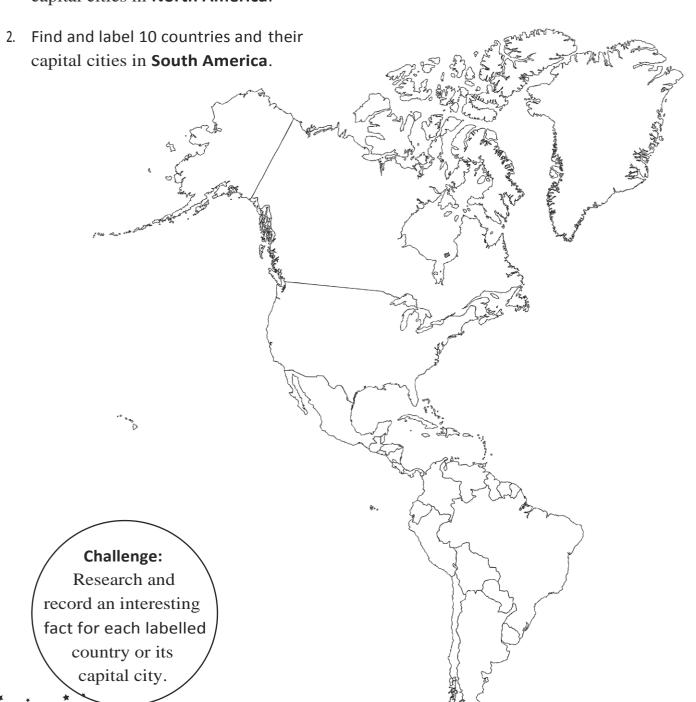


I can identify the countries of North and South America.

I can identify the capital city of a country.

1. Find and label 10 countries and their capital cities in **North America**.

**plan**it



Geography | Year 6 | The And

g Americas | Continents, Countries and Cities | Lesson 1



